KERN COUNTY

WHERE ARE COLLISIONS **HAPPENING?**

The County of Los Angeles manages nearly 3,300 miles²⁴ of roads that traverse urban, suburban, ruralmountain, and desert areas. This creates a level of complexity in achieving the Vision Zero goal because unincorporated County roadways vary drastically based on the terrain and surrounding land uses.

Collision data for the five year period between 2013-2017 showed that fatal and severe injury collisions occurred in every unincorporated community with the majority having occurred in urbanized areas.

COLLISION CONCENTRATION **CORRIDORS**

Further analysis of collision data identified where there are concentrations of fatal and severe injury collisions. A Collision Concentration Corridor is defined as any half-mile roadway segment that contained three or more fatal or severe injury collisions between January 1, 2013 and December 31, 2017.

Overlapping half-mile segments were combined to create continuous corridors for evaluation purposes.

50% of fatal and severe injury collisions occurred on approximately 3.8% (125 miles) of the roadways²⁵ managed by the County.

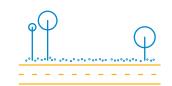
Unincorporated County roadways may be:



• Fully developed with concrete curbs, with or without sidewalks, in denselypopulated communities;

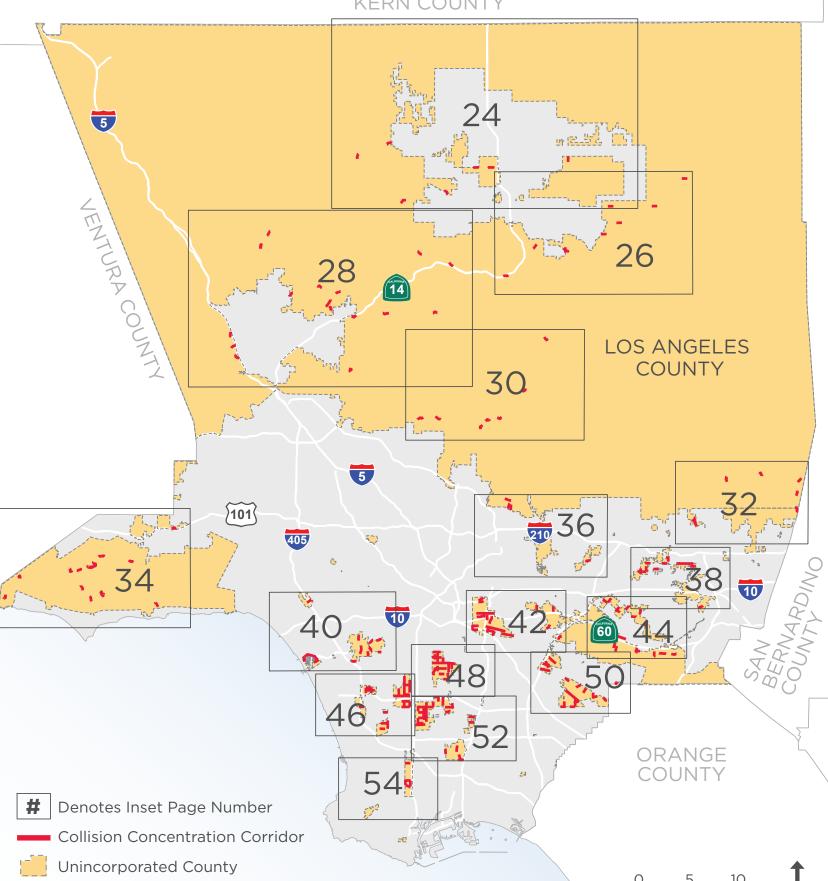


• Narrow, winding, with two lanes, in the mountains; or

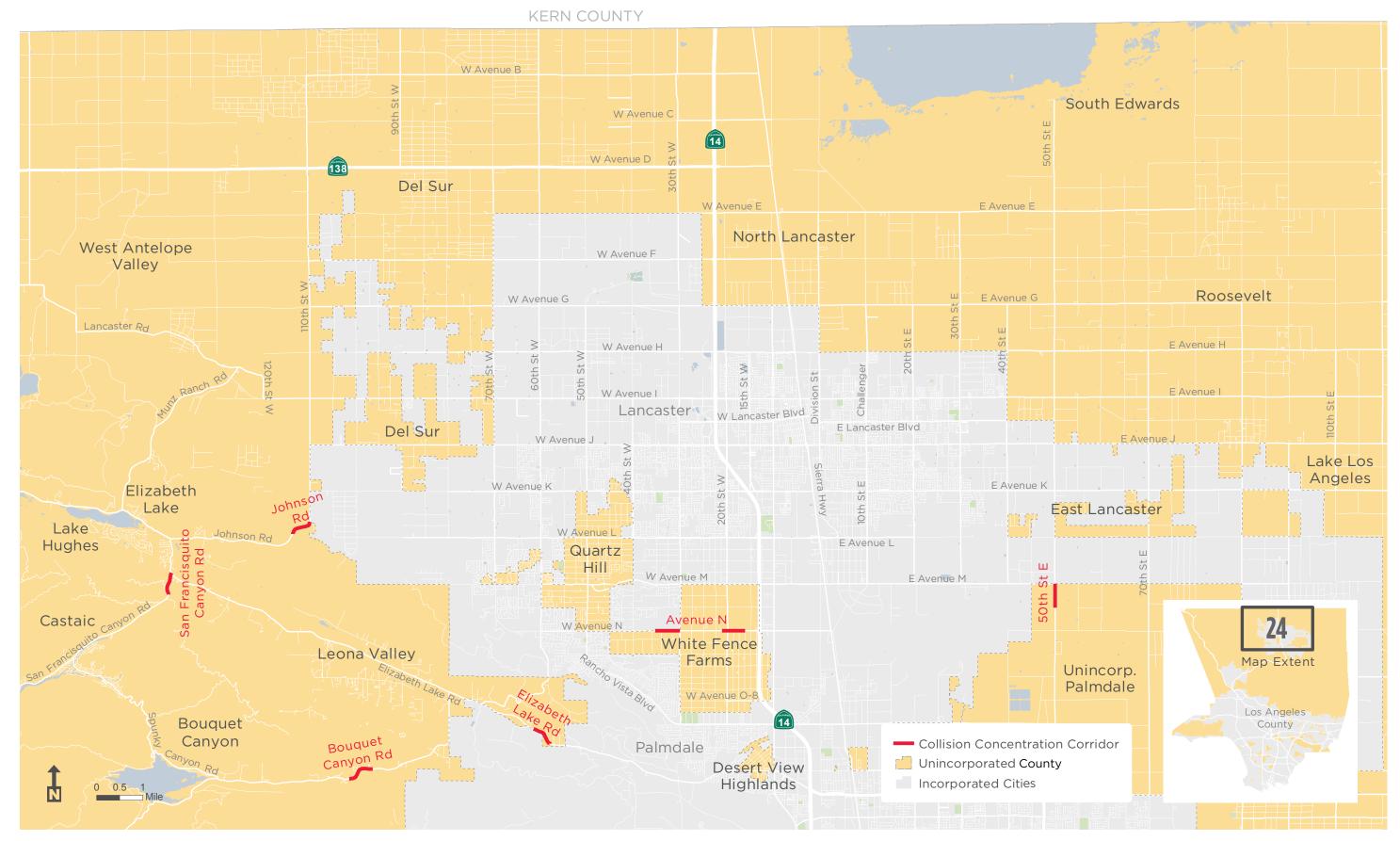


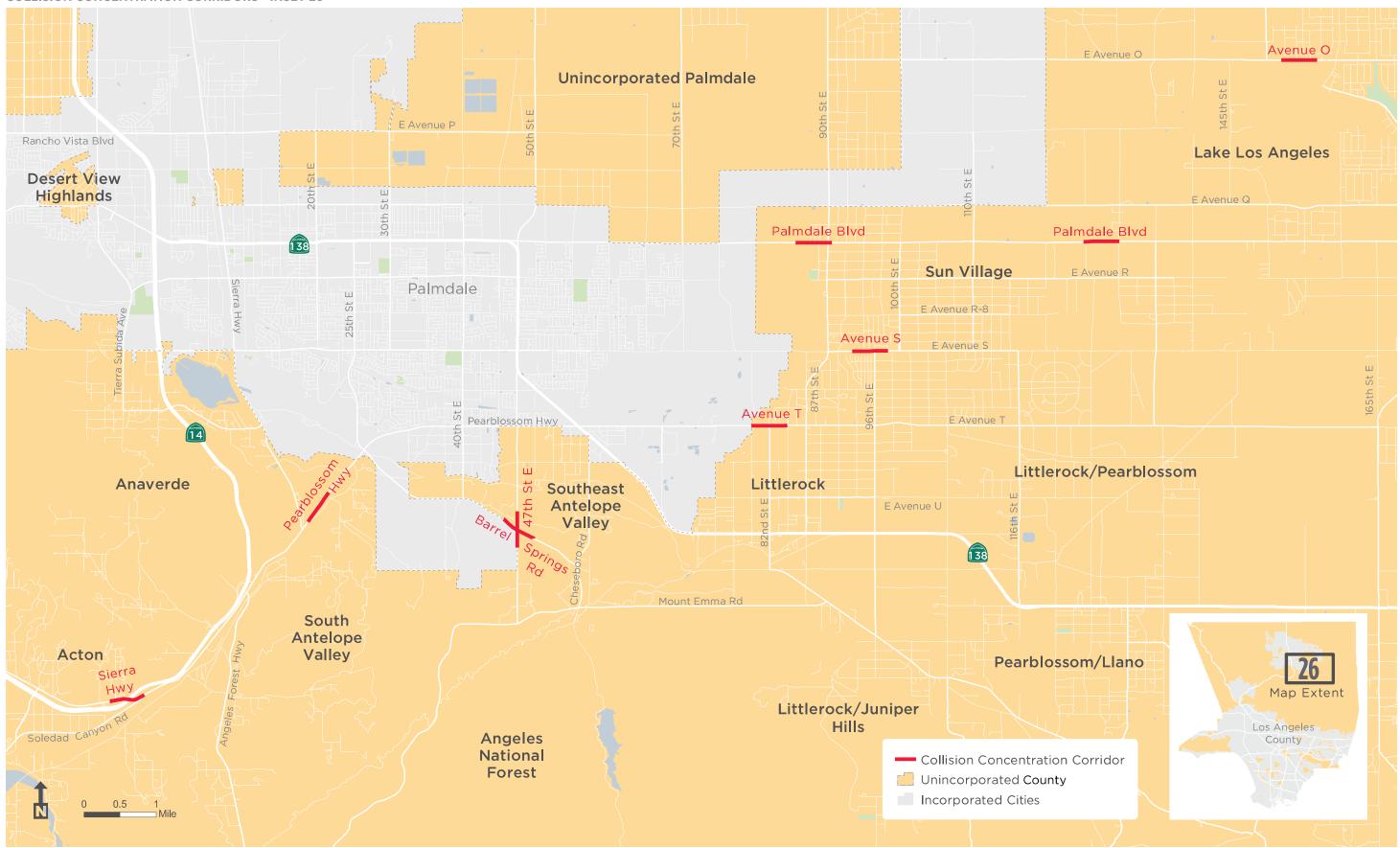
• Generally flat, straight, with gravel or sand shoulders, in the desert areas.

Incorporated Cities

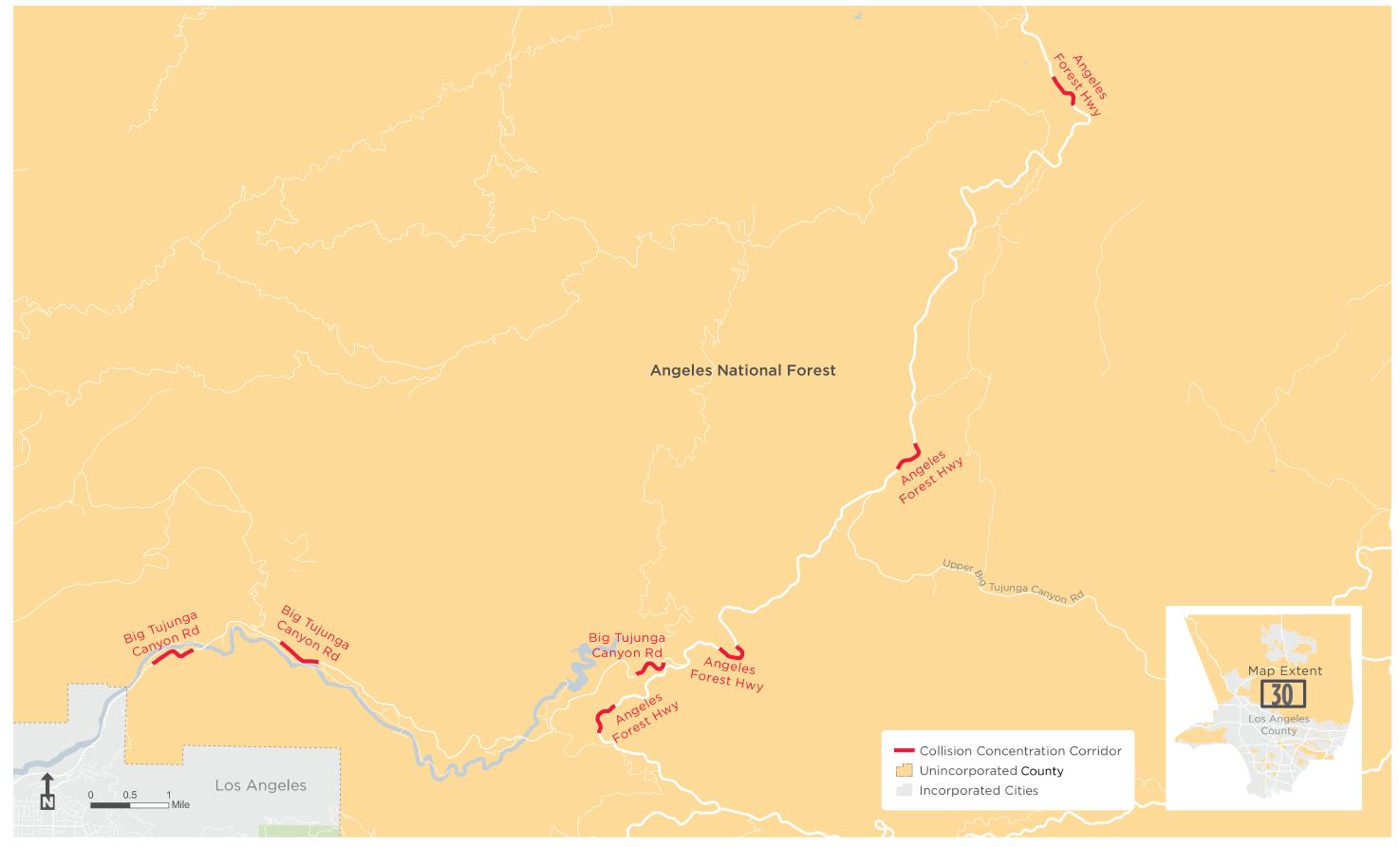


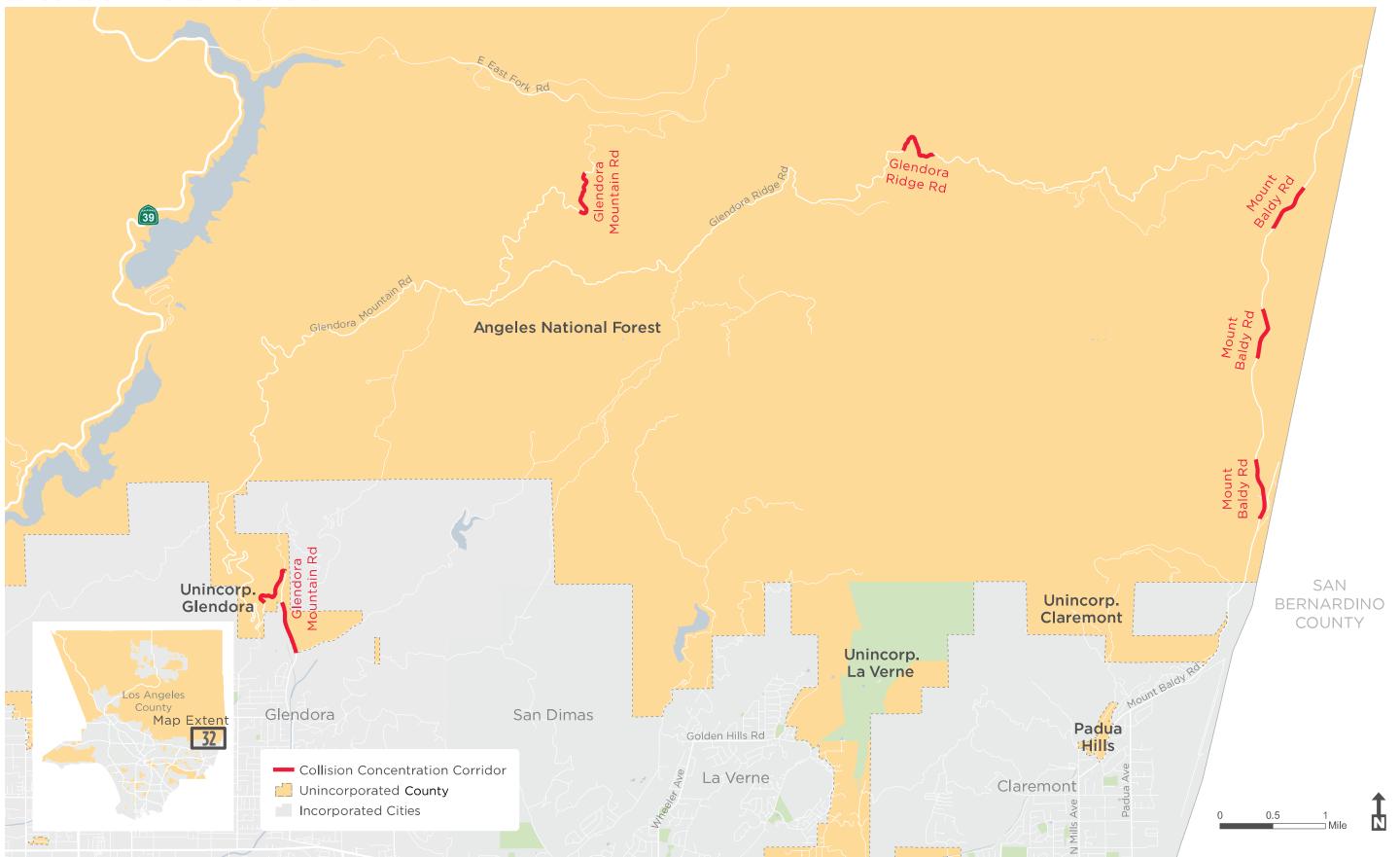
0 5 10 aggregation Miles f R

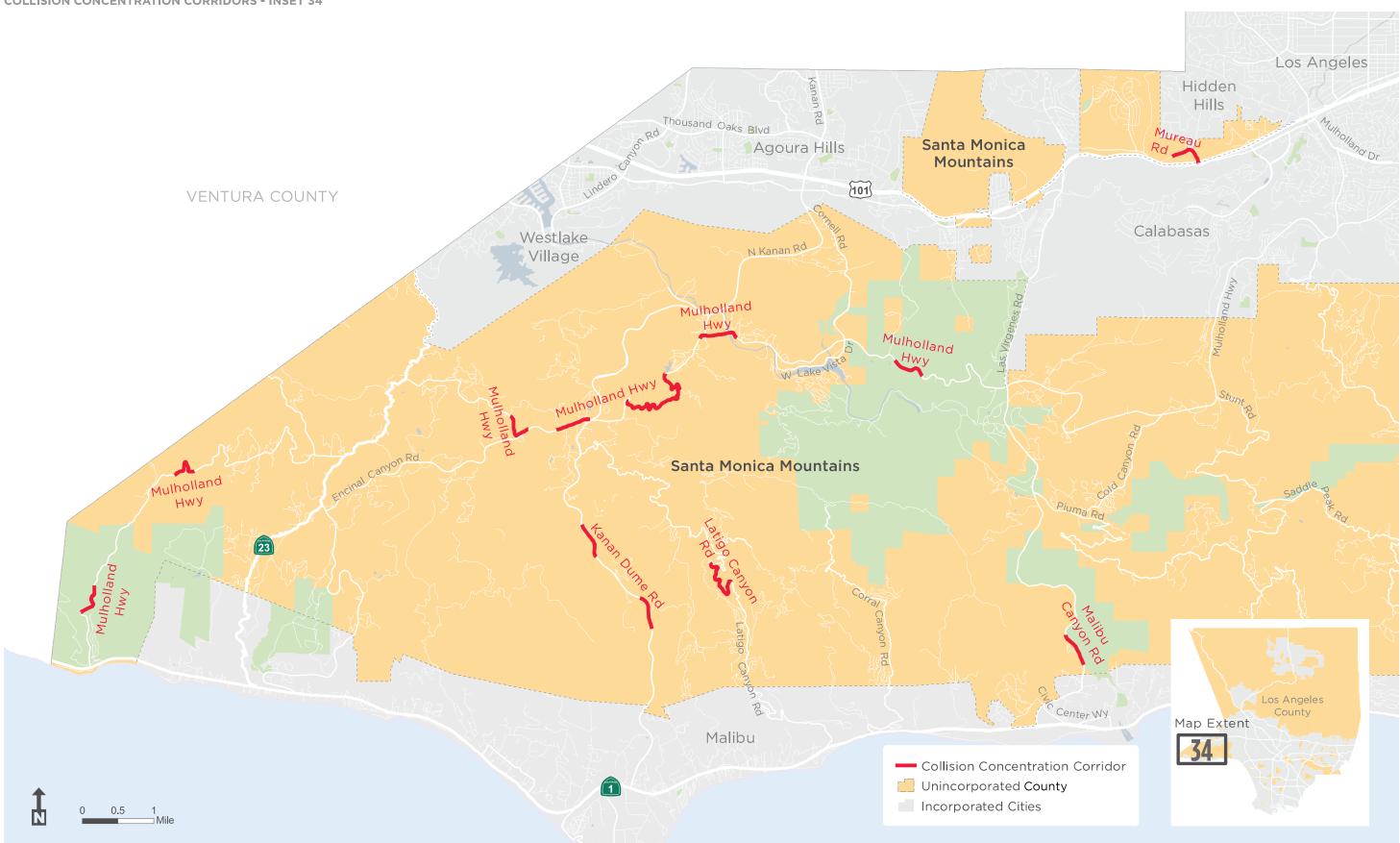




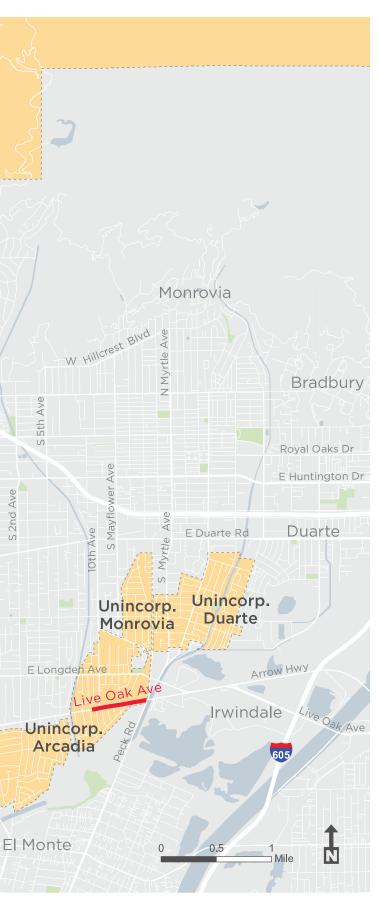


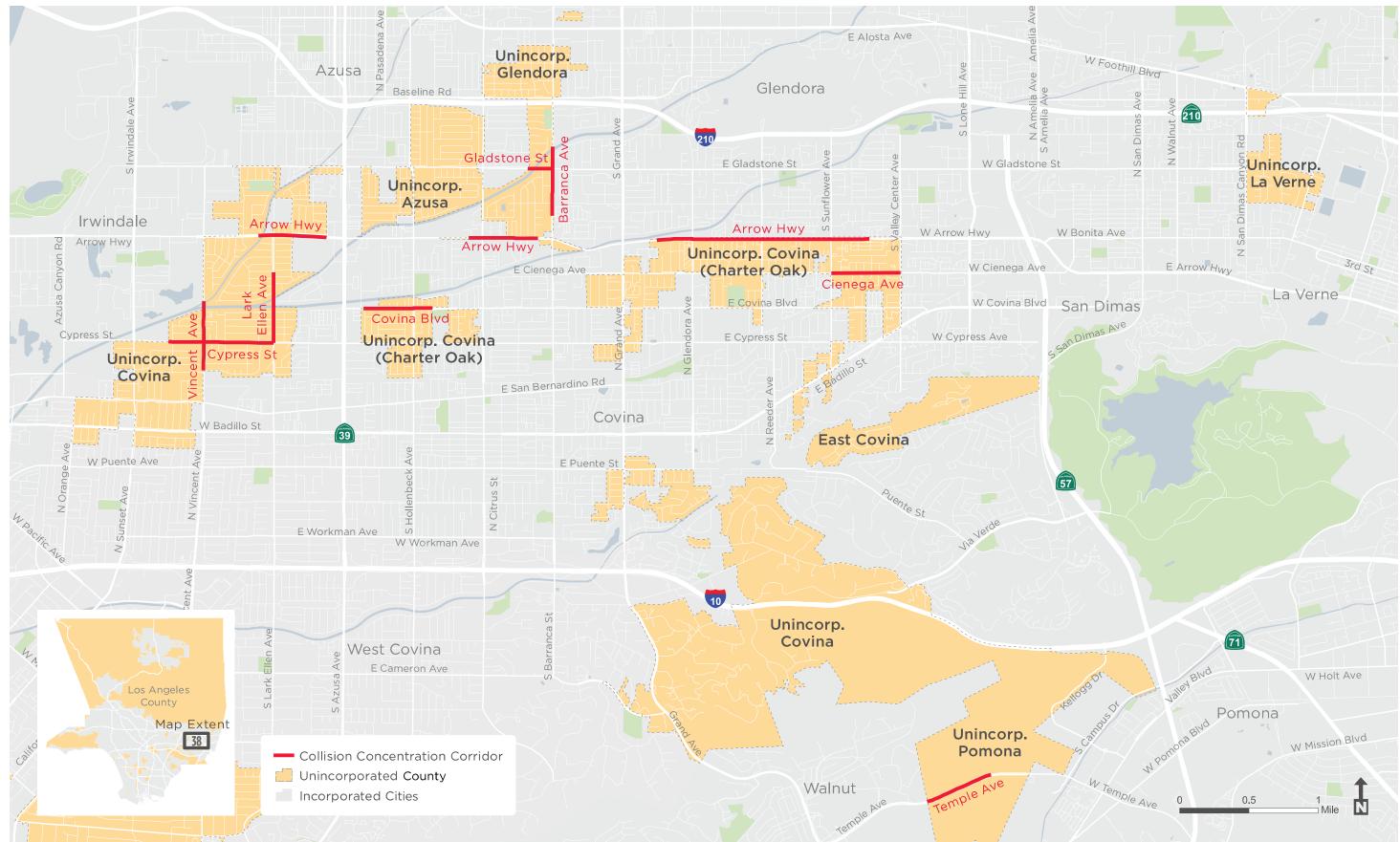


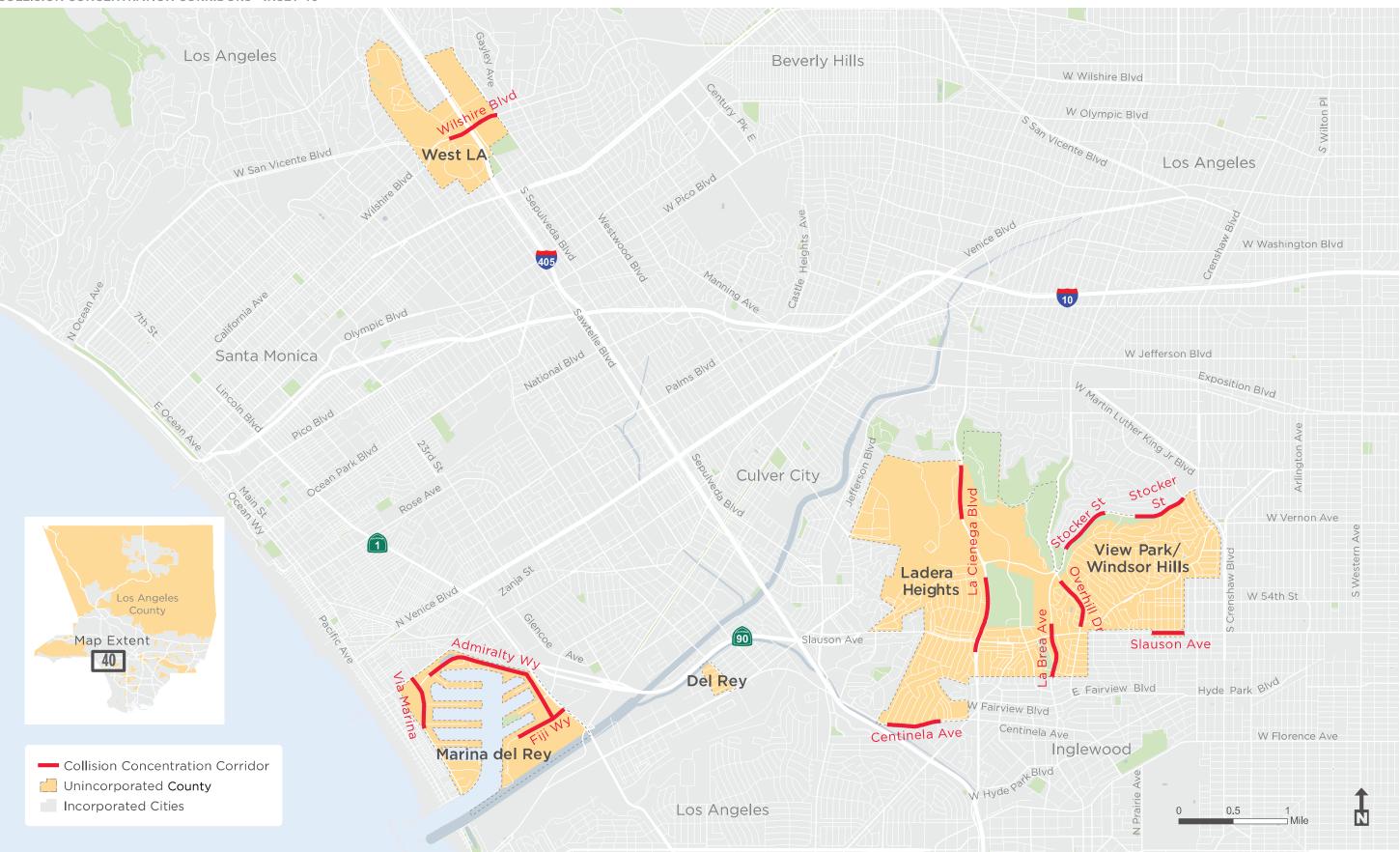


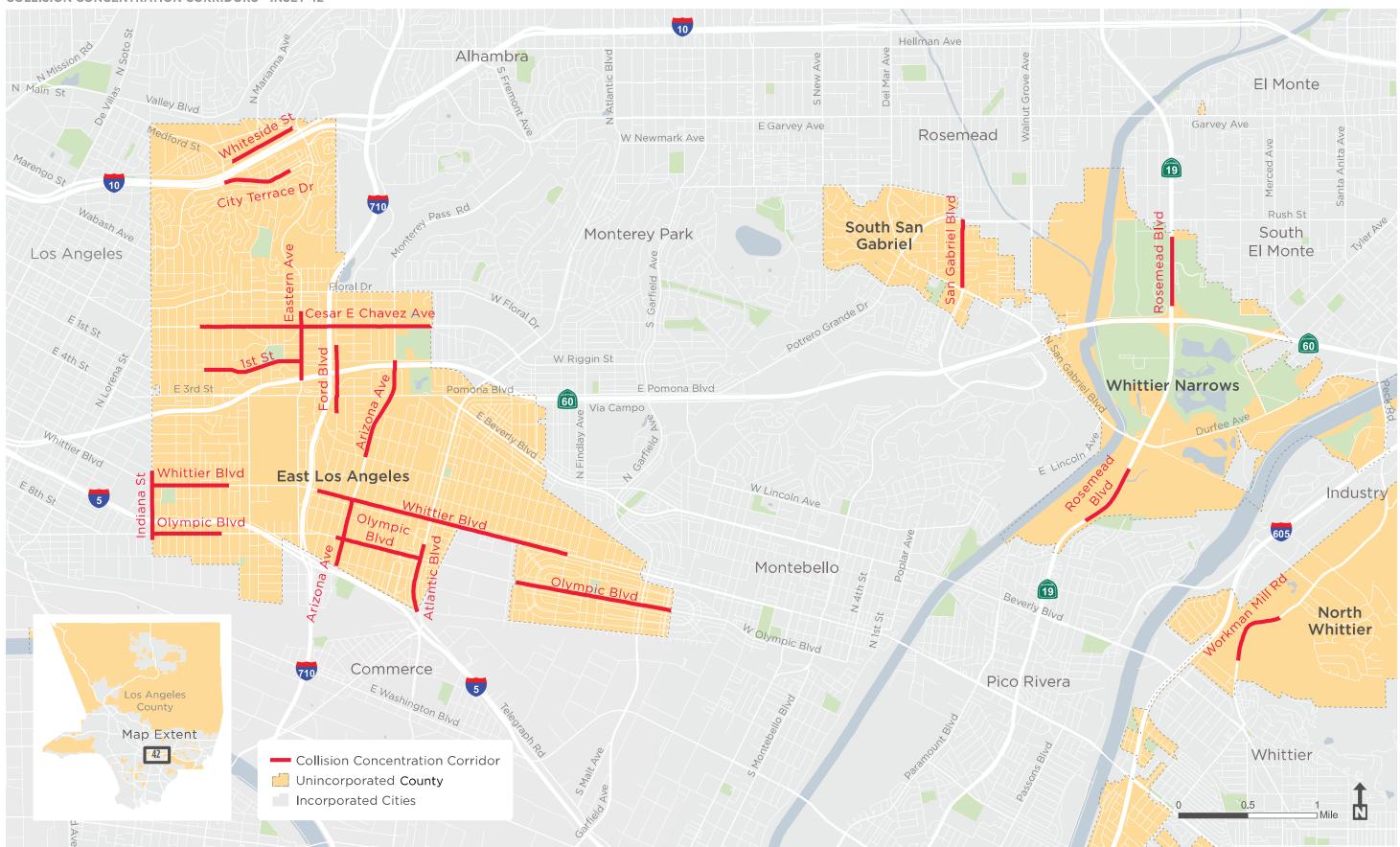


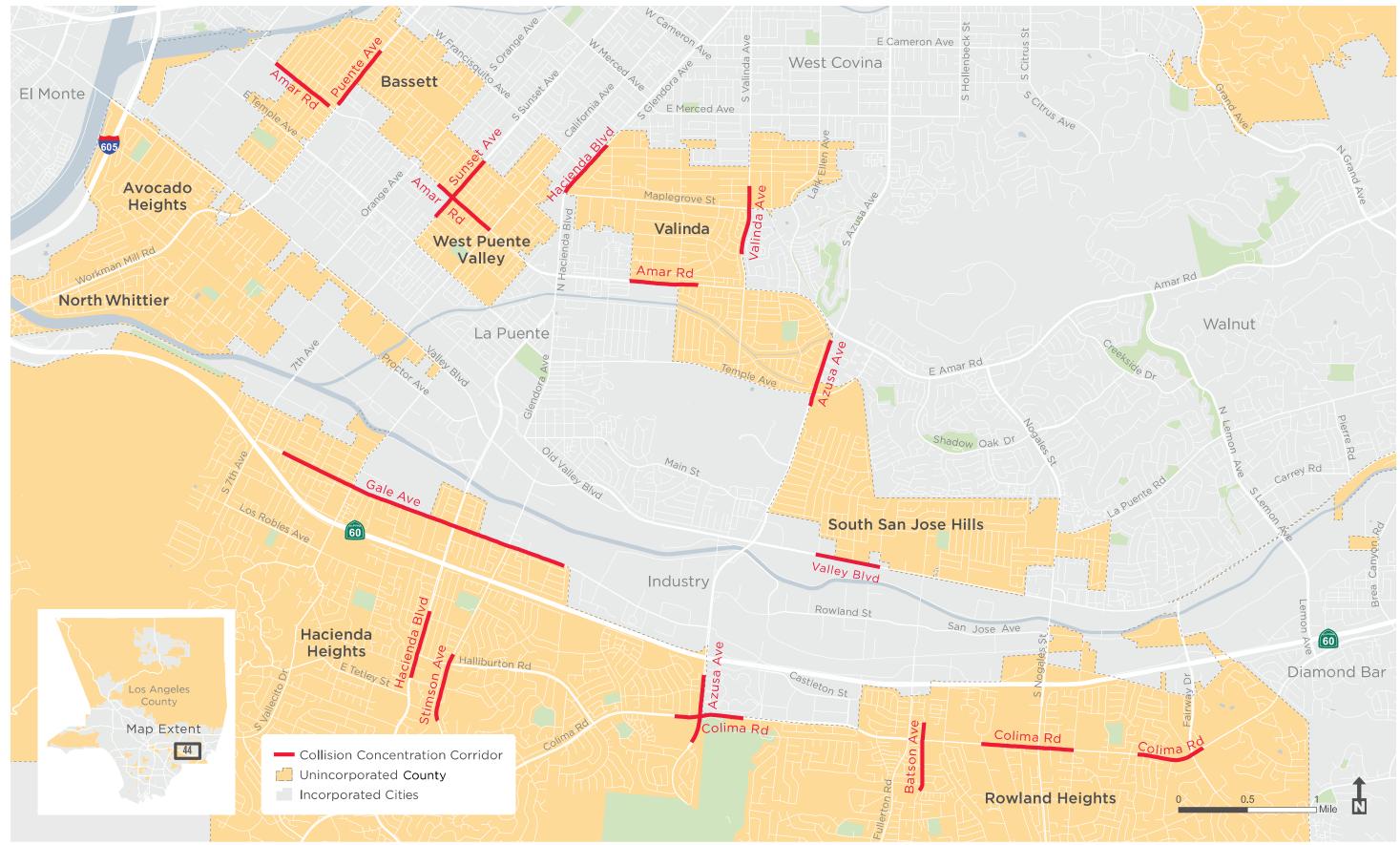
La Canada Flintridge S E Altadena Dr Altadena Highland Dr E Mendocino St East W Woodbury Rd **Pasadena** Ì Lida St Ц E Washington Blvd Sierra Madre Z E Grandview Ave E Mountain St W Sierra Madre Blvd Glendale E Orange Grove Blvd 1 i Pasadena W Foothill Blvd E Foothill Blvd E Walnut St W Walnut St 210 E Colorado Blvd W Green St E Green St E Del Mar Blvd ഗ 0 San Pasqual Colorado B East E California Blvd Pasadena / Yosemite Dr S Arcadia W Huntington Dr Arden Rd Campus Dr Loma Rd S Oa 19 San Marino St Meridian St Northeast S San Gabriel Ш W Longden Ave Longden Ave South Pasadena W Roses Rd Las Tunas Dr Los Angeles Õ Map Extent - E Las Tunas Dr N Las Tunas Dr Z 36 Olive St Freer St Broadway E-Broadway San Gabriel Temple City - Collision Concentration Corridor 📙 Unincorporated County E Mission Rd Incorporated Cities Grand A D

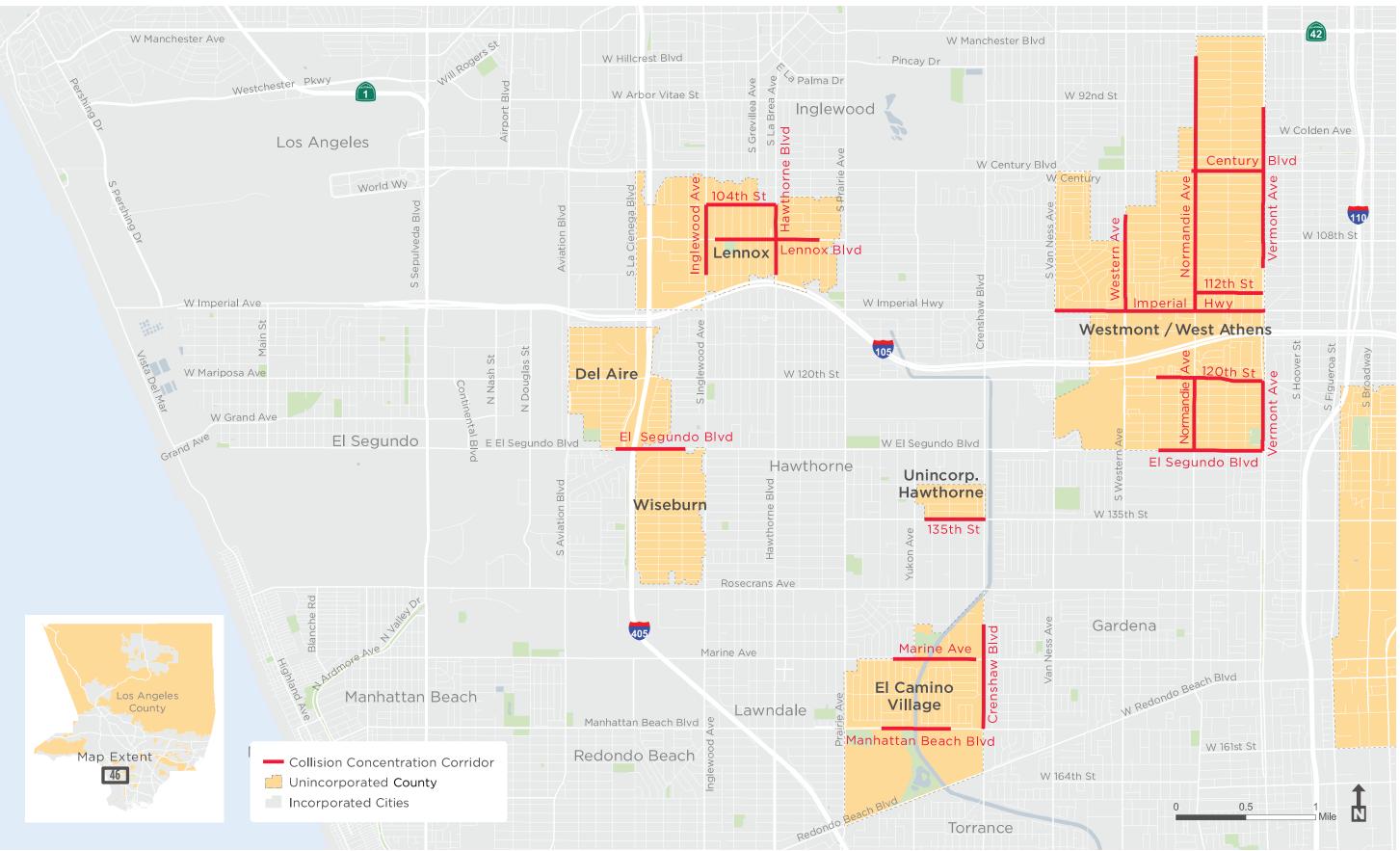


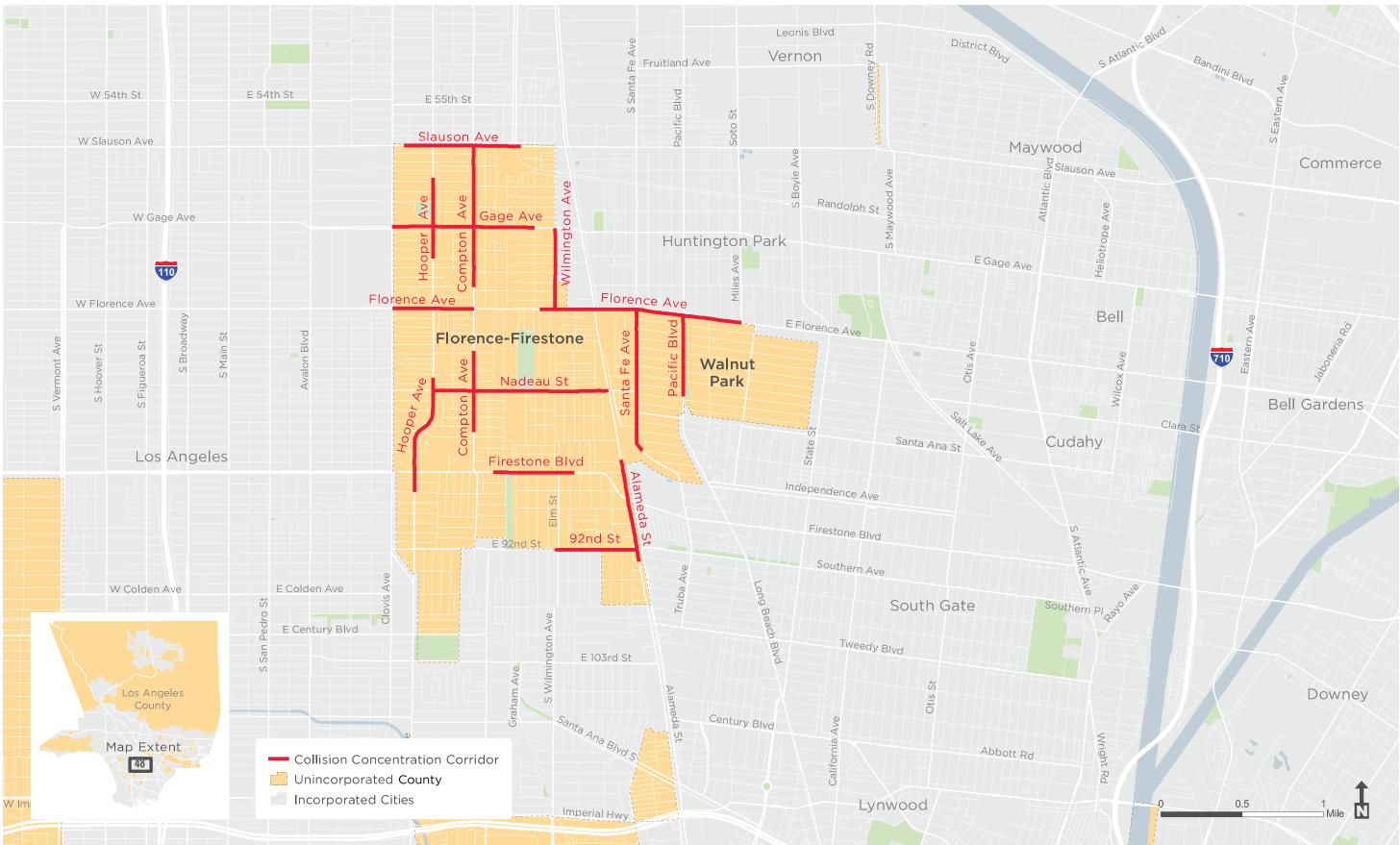


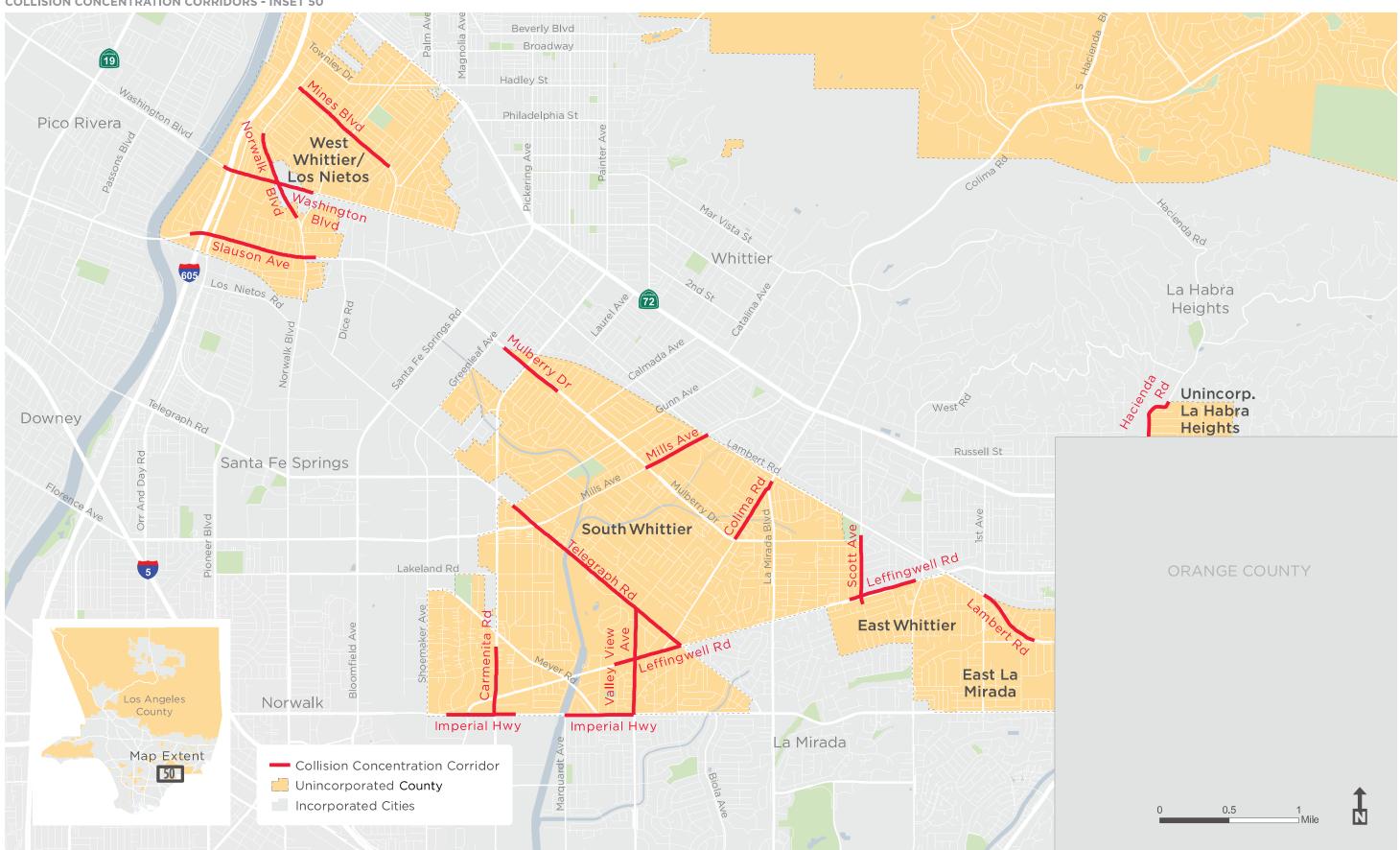


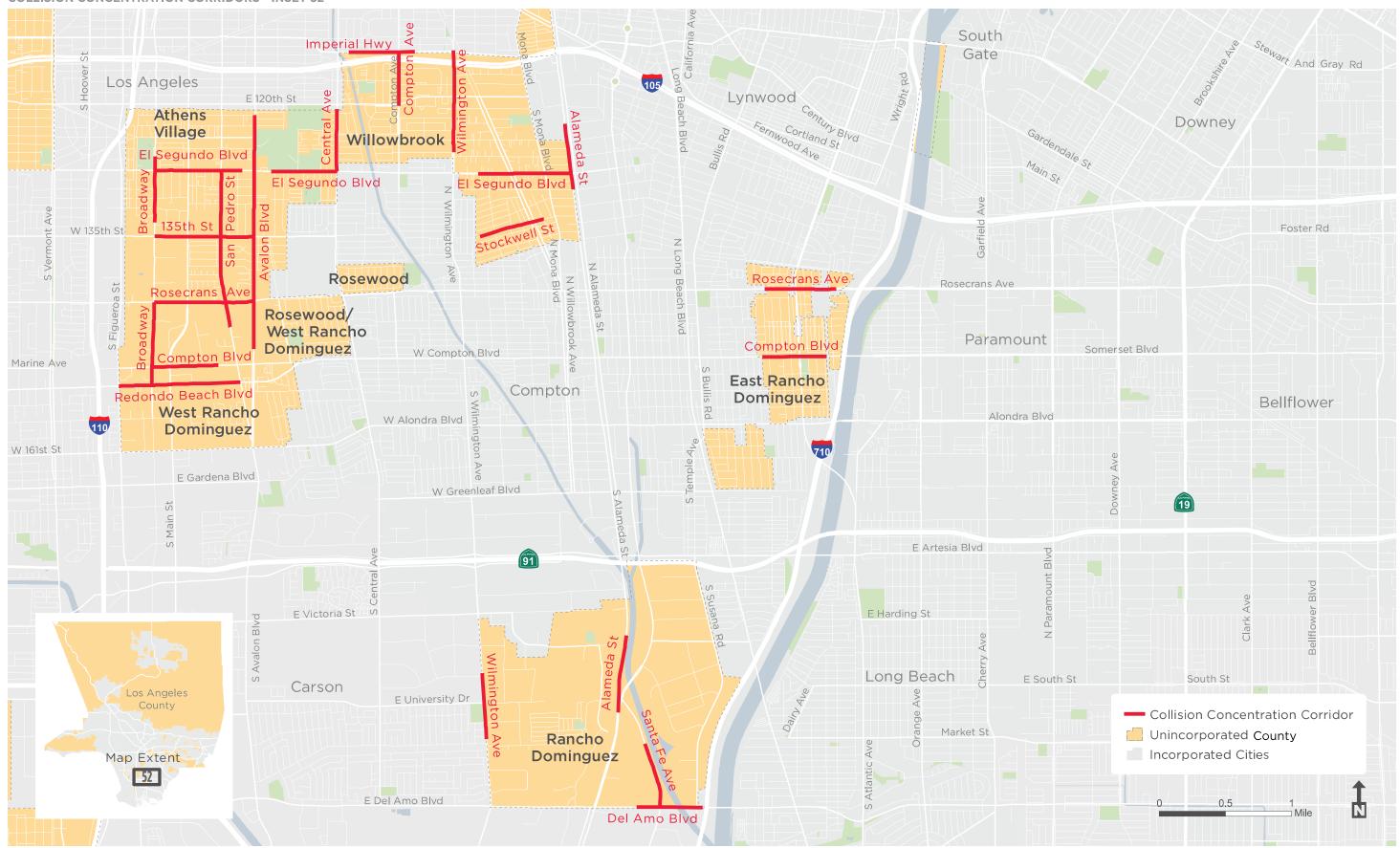












Vision Zero Los Angeles County

